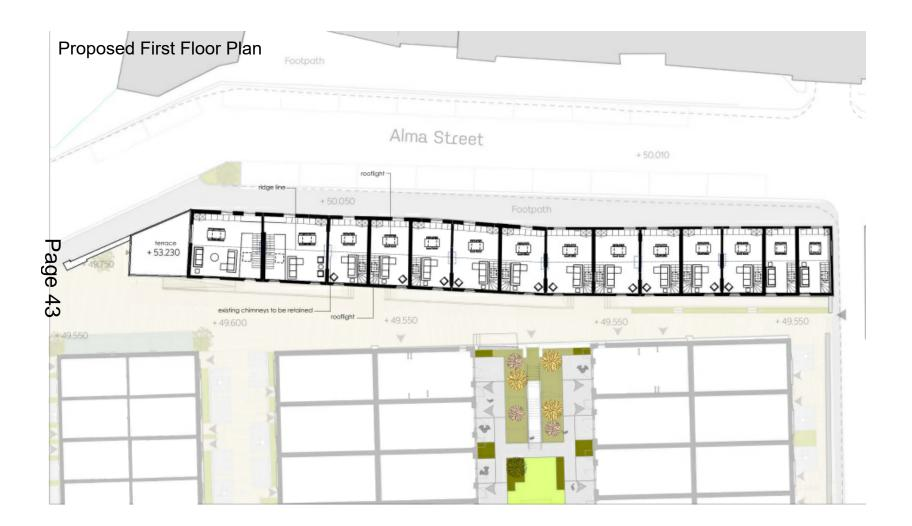


Proposed West Elevation

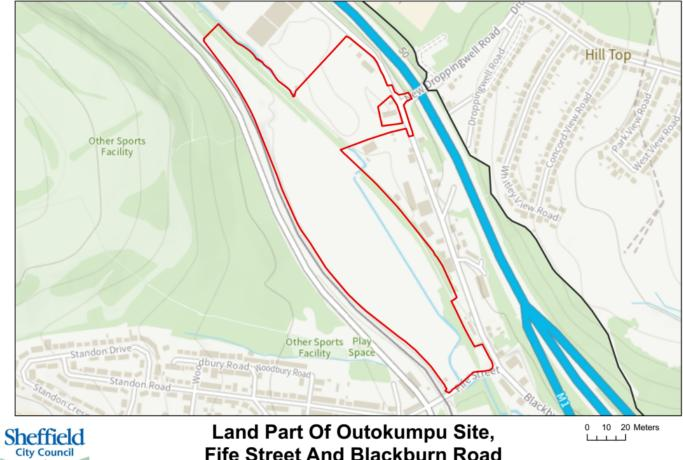
Proposed East Elevation





20/02550/FUL

- Full planning application for enabling works comprising access, clearance and remediation, reprofiling, drainage, flood mitigation, landscaping and associated works
- Land Part Of Outokumpu Site, Fife Street And Blackburn Road
- And Storage Land At Grange Mill Lane, Sheffield, S9
- Applicant: Junction 34 Limited
- Recommendation: Grant Conditionally



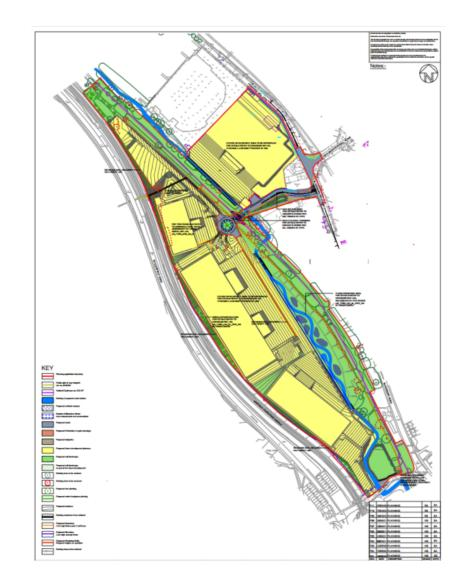
Fife Street And Blackburn Road And Storage Land At Grange Mill Lane, S9

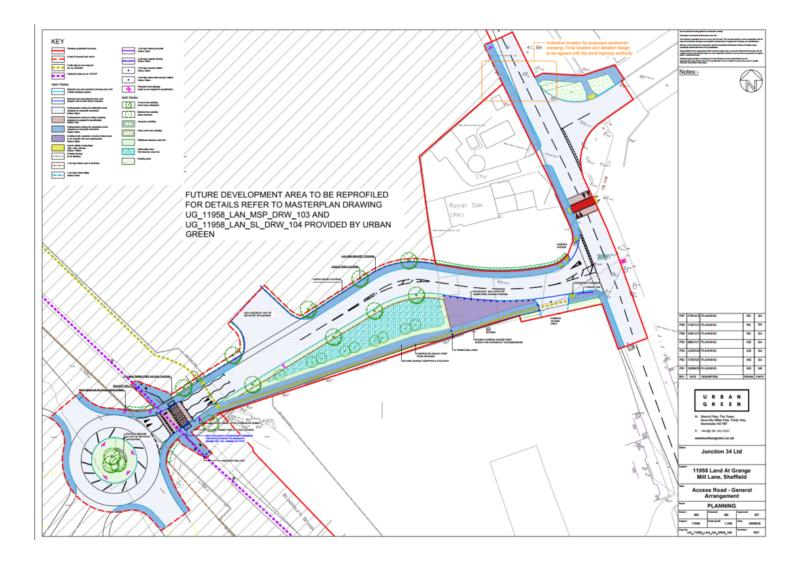
Page 45



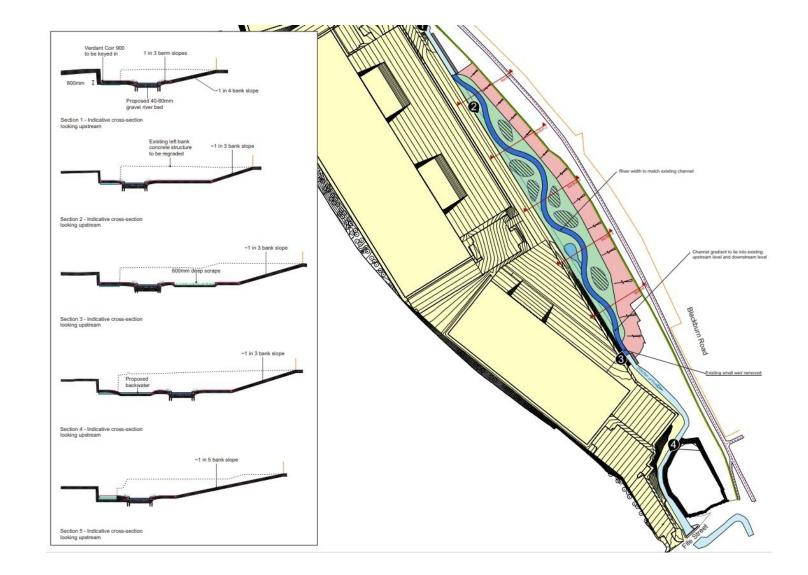


Fife Street And Blackburn Road Planning Service And Storage Land At Grange Mill Lane, S9 © Crown copyright and database rights 2022 Ordnance Survey 100018816.





Page 48



Page 49









